Technical Memorandum 8-1 Recration Use and Visitor Surveys Study

Attachment 8-1D

Photographs of Recreational Trail Use Impact Sites

Yuba River Development Project FERC Project No. 2246

April 2013

©2013, Yuba County Water Agency All Rights Reserved

List of Figures

Figure No.	Description	Page No.
Figure 1. Photograph of use	e impact site DT01 on 8 Ball Trail	D-1
Figure 2. Photograph of use	e impact site DT03 on Bullards Bar Trail	D-2
Figure 3. Photograph of use	e impact site DT05 on Bullards Bar Trail	D-3
Figure 4. Photograph of use	e impact site E01 on Bullards Bar Trail	D-4
Figure 5. Photograph of use	e impact site E02 on Bullards Bar Trail	D-5
Figure 6. Photograph of use	e impact site E03 on Bullards Bar Trail	D-6
Figure 7. Photograph of use	e impact site E04 on Bullards Bar Trail	D-7
Figure 8. Photograph of use	e impact site E05 on Bullards Bar Trail	D-8
Figure 9. Photograph of use	e impact site E06 on Bullards Bar Trail	D-9
Figure 10. Photograph of u	se impact site E07 on Rebel Ridge Trail	D-10
Figure 11. Photograph of u	se impact site E08 on Bullards Bar Trail	D-11
Figure 12. Photograph of u	se impact site E09 on Bullards Bar Trail	D-12
Figure 13. Photograph of u	se impact site E10 on Bullards Bar Trail	D-13
Figure 14. Photograph of u	se impact site E11 on Bullards Bar Trail	D-14
Figure 15. Photograph of u	se impact site FR01 on Moran Trail	D-15

Yuba County Water Agency Yuba River Development Project FERC Project No. 2246

Page Left Blank



Figure 1. Photograph of use impact site DT01 on 8 Ball Trail.



Figure 2. Photograph of use impact site DT03 on Bullards Bar Trail.



Figure 3. Photograph of use impact site DT05 on Bullards Bar Trail.



Figure 4. Photograph of use impact site E01 on Bullards Bar Trail.



Figure 5. Photograph of use impact site E02 on Bullards Bar Trail.



Figure 6. Photograph of use impact site E03 on Bullards Bar Trail.



Figure 7. Photograph of use impact site E04 on Bullards Bar Trail.




Figure 8. Photograph of use impact site E05 on Bullards Bar Trail.



Figure 9. Photograph of use impact site E06 on Bullards Bar Trail.



Figure 10. Photograph of use impact site E07 on Rebel Ridge Trail.



Figure 11. Photograph of use impact site E08 on Bullards Bar Trail.



Figure 12. Photograph of use impact site E09 on Bullards Bar Trail.



Figure 13. Photograph of use impact site E10 on Bullards Bar Trail.



Figure 14. Photograph of use impact site E11 on Bullards Bar Trail.



Figure 15. Photograph of use impact site FR01 on Moran Trail.

Yuba County Water Agency Yuba River Development Project FERC Project No. 2246

Page Left Blank

Technical Memorandum 8-1

Recreation Use and Visitor Surveys Study

Attachment 8-1E

Site-specific Use Impact Evaluations for Recurrent Shoreline Dispersed Sites on New Bullards Bar Reservoir

Yuba River Development Project

FERC Project No. 2246

April 2013

©2013, Yuba County Water Agency All Rights Reserved

Table No. Description Description Description Page No. Detailed use impact inventory for recurrent dispersed recreation sites along the New Bullards Bar Reservoir shoreline. E-1

List of Figures Description Figure No. Page No. 1. Photographs of recurrent shoreline use impact site RR01......E-3 2. 3. Photograph of recurrent shoreline use impact site RR03..... E-5 4. Photographs of recurrent shoreline use impact site RR04...... 5. Photographs of recurrent shoreline use impact site RR05........................E-6 6. 7. Photographs of recurrent shoreline use impact site RR07...... E-7 8. Photograph of recurrent shoreline use impact site RR08..... E-8 9. Photographs of recurrent shoreline use impact site RR09..... E-8 10. 11. Photographs of recurrent shoreline use impact site RR11.....E-12 12. Photographs of recurrent shoreline use impact site RR12........................E-13 13. Photographs of recurrent shoreline use impact site RR13.....E-15

Yuba County Water Agency Yuba River Development Project FERC Project No. 2246

Page Left Blank

Table 1. Detailed use impact inventory for recurrent dispersed recreation sites along the New Bullards Bar Reservoir shoreline.

Impact Parameters	Site ID							
	RR001	RR002	RR003	RR004	RR005	RR006	RR007	
Date	9/17/12	9/17/12	9/17/12	9/17/12	9/17/12	9/17/12	9/17/12	
Relative to NMWSE	Above	Below	Below	Above	Below	Below	Below	
Litter	Trace	None	Trace	None	Bucketful	Trace	Trace	
Site Dumping	No	No	No	No	No	No	No	
Tree Cutting	Medium	None	Low	Low	None	None	None	
Access Barriers	No barriers	No barriers	No barriers	No barriers	No barriers	No barriers	No barriers	
Fire Rings	2	1	3	1	1	1	1	
Fire Rings w/o Clearance	1	0	0	0	0	0	0	
Veg Type Forest Percent	100	20	0	100	0	0	0	
Veg Type Meadow Percent	0	0	0	0	0	0	0	
Vegetation Type Riparian	0	80	100	0	0	0	0	
Veg Type Other Percent	0	0	0	0	100	100	100	
Soil Type Sandy Percent	100	0	50	100	100	100	100	
Soil Type Clay Percent	0	100	50	0	0	0	0	
Soil Type Rock Percent	0	0	0	0	0	0	0	
Shade	Medium	Low	Low	Medium	Low	None	None	
Screening	NA-single site	NA-single site	NA-single site	NA-single site	NA-single site	NA-single site	NA-single site	
Reservoir Views	High quality	High quality	High quality	High quality	High quality	High quality	High quality	
Landscape Views	High quality	High quality	High quality	High quality	High quality	High quality	High quality	
Reservoir Proximity	0-100'	0-100'	0-100'	0-100'	0-100'	0-100'	0-100'	
Reservoir Accessibility	Medium (20-200')	Medium (20-200')	Medium (20-200')	Medium (20-200')	Easy (<20')	Medium (20-200')	Medium (20-200')	
Creeks Nearby	None	200'+	None	None	None	None	None	
Hiking Trail	None	None	None	None	None	None	None	
Trail Length (Ft)								
OHV Use	No	No	No	No	No	No	No	
Bare Ground	Low (small areas)	Low (small areas)	Low (small areas)	Low (small areas)	Low (small areas)	Low (small areas)	Low (small areas)	
Tent Pad Availability	Up to 2	More than 2 (quality)	More than 2 (quality)	More than 2 (quality)	Few, low quality	Few, low quality	Few, low quality	
White Flowers	0	0	0	0	0	0	0	
Dispersed Site Type	Single	Single	Cluster	Single	Single	Single	Single	
Group Size, Typical	1	1	1	1	1	1	1	
Group Size, Max	1	1	3	1	1	1	1	
Access to Site	From lake	From lake	From lake	From lake	From lake	From lake	From lake	
Distinct Parking Spaces	No parking	No parking	No parking	No parking	No parking	No parking	No parking	
Squatter Use	None	None	None	None	None	None	None	
# Fire Rings	1	1	3	1	1	1	1	
Impact Area (ft) (North-South)	25	35	50	25	20	30	25	
Impact Area (ft) (East-West)	35	150	100	125	20	30	25	

Table 1. (continued)

Impact Parameters	Site ID						
	RR008	RR009	RR010	RR011	RR012	RR013	RR014
Date	9/17/12	9/17/12	9/17/12	9/17/12	9/17/12	9/17/12	9/17/12
Relative to NMWSE	Below	Below	Above	Below	Below	Below	Below
Litter	Trace	Trace	Handful	Bucketful	Bucketful	Bucketful	Trace
Site Dumping	No	No	No	No	No	No	No
Tree Cutting	None	None	Medium	Low	Low	Low	None
Access Barriers	No barriers	No barriers	No barriers	No barriers	No barriers	No barriers	No barriers
Fire Rings	1	1	1	2	1	1	1
Fire Rings w/o Clearance	0	0	0	1	0	0	0
Veg Type Forest Percent	0	0	100	25	0	0	0
Veg Type Meadow Percent	0	0	0	0	0	0	0
Vegetation Type Riparian	0	0	0	25	20	20	0
Veg Type Other Percent	100	100	0	50	80	80	100
Soil Type Sandy Percent	25	50	0	100	100	100	100
Soil Type Clay Percent	0	50	100	0	0	0	0
Soil Type Rock Percent	75	0	0	0	0	0	0
Shade	None	None	High	Medium	Low	Low	Low
Screening	NA-single site	NA-single site	NA-single site	NA-single site	NA-single site	NA-single site	NA-single site
Reservoir Views	High quality	High quality	High quality	High quality	High quality	High quality	High quality
Landscape Views	High quality	High quality	High quality	High quality	High quality	High quality	High quality
Reservoir Proximity	0-100'	0-100'	0-100'	0-100'	0-100'	0-100'	0-100'
Reservoir Accessibility	Medium (20-200')	Medium (20-200')	Medium (20-200')	Medium (20-200')	Medium (20-200')	Medium (20-200')	Medium (20-200')
Creeks Nearby	None	None	None	None	None	200'+	200'+
Hiking Trail	None	None	User-created	None	None	None	None
Trail Length (Ft)			150		0		
OHV Use	No	No	No	No	No	No	No
Bare Ground	Low (small areas)	Low (small areas)	Med (large areas)	Low (small areas)	Low (small areas)	Low (small areas)	Low (small areas)
Tent Pad Availability	Few, low quality	Few, low quality	Up to 2	More than 2 (quality)	More than 2 (quality)	More than 2 (quality)	Few, low quality
White Flowers	3	0	20	2	2	3	0
Dispersed Site Type	Single	Single	Single	Single	Single	Single	Single
Group Size, Typical	1	1	1	1	1	1	1
Group Size, Max	1	1	1	1	1	1	1
Access to Site	Trail from lake	From lake	From lake	From lake	From lake	From lake	From lake
Distinct Parking Spaces	No parking	No parking	No parking	No parking	No parking	No parking	No parking
Squatter Use	None	None	None	None	None	None	None
# Fire Rings	1	1	1	1	1	1	1
Impact Area (ft) (North-South)	30	25	50	125	100	75	75
Impact Area (ft) (East-West)	25	35	125	60	100	100	50




Figure 1. Photographs of recurrent shoreline use impact site RR01.



Figure 2. Photographs of recurrent shoreline use impact site RR02.



Figure 3. Photograph of recurrent shoreline use impact site RR03.



Figure 4. Photographs of recurrent shoreline use impact site RR04.




Figure 5. Photographs of recurrent shoreline use impact site RR05.



Figure 6. Photograph of recurrent shoreline use impact site RR06.



Figure 7. Photographs of recurrent shoreline use impact site RR07.



Figure 8. Photograph of recurrent shoreline use impact site RR08.



Figure 9. Photographs of recurrent shoreline use impact site RR09.



Figure 9. (continued)



Figure 10. Photographs of recurrent shoreline use impact site RR10.



Figure 10. (continued)



Figure 11. Photographs of recurrent shoreline use impact site RR11.



Figure 12. Photographs of recurrent shoreline use impact site RR12.



Figure 12. (continued)



Figure 13. Photographs of recurrent shoreline use impact site RR13.



Figure 13. (continued)

Note: No photographs available for site RR14 at request of visitors at the site at the time of evaluation.

Technical Memorandum 8-1 Recreation Use and Visitor Surveys Study

Attachment 8-1F

Visitor Survey Open-Ended Responses

Yuba River Development Project

FERC Project No. 2246

April 2013

©2013, Yuba County Water Agency *All Rights Reserved*

List of Tables

Table	No. Description	Page No.
1.	Identification of qualities that make NBBR special or unique	F-1
2.	Types of facility conditions noted as unacceptable by visitors to New Bullards	Bar
	Reservoir	F-9
3.	Types of access conditions rated as unacceptable by visitors to New Bullards	Bar
	Reservoir	F-13
4.	Types of information resource-related conditions rated as unacceptable by visi	tors
	to New Bullards Bar Reservoir	F-14
5.	Why visitors did not feel safe at New Bullards Bar Reservoir	F-15
6.	Locations where respondents felt at risk at New Bullards Bar Reservoir	F-17
7.	Additional comments about visiting New Bullards Bar Reservoir	F-18

Yuba County Water Agency Yuba River Development Project FERC Project No. 2246

Page Left Blank

Uniqueness

Table 1. Ident	Table 1. Identification of qualities that make NBBR special or unique.			
Type of Visitors	Theme	Special or Unique		
		It's all nicer, better access, service, etc.		
		Flushing toilets. Private sites		
		We live 3minutes from Lake Natoma		
	Accessibility/	Enjoy the peace and the clean restrooms		
	Amenity	Close to Downieville mountain bike riding		
		Centrally located for groups meet up to converge		
		Drive is easy here and we love the two National Forests		
		Favorite spot due to easy access, don't have to hike in - very accessible		
		The campgrounds are exceptional		
		Clean camping facilities and beautiful scenery. Well maintained facilities. Good flow		
		of traffic to load and unload boats.		
		It has some boat-in only campgrounds		
		Good campgrounds, drawback not closer to lake		
		Good options here at NBBR like the space afforded between campsites here the most		
		The campgrounds are good, spaced nicely, and maintained well. The reservoir is great		
		with clear water and many places to relax. Our favorite is up river at a waterfall. We		
		will anchor and spend the whole day swimming and relaxing.		
		Better camping here		
		Boat access camping is great but uncommon		
		More difficult to camp on lake than other places I've been		
		Bullards Bar, with all its "fingers" and coves offers boaters many different places to ski		
		or anchor. The couple of waterfalls are neat on-lake destinations to explore. Boat in		
Overnight		camping is unique. Having several sis relief bathrooms on the water is great.		
Visitors		Cabin nearby, not as "discovered" as Tahoe		
		Best here due to shade, size of lake, quality of campers		
	Campground	The campground is well laid out. Nice firepots. So far it seems similar to other camp areas.		
		Less expensive camping, less organized at boat launches - like warmer water here		
		Paved camp areas, bear lockers, spacious campsites, well shaded, well maintained		
		facilities		
		Awesome here, great campsites		
		Like the camping here - first time visitors		
		Large group campgrounds		
		Great campsites		
		Dock C picnic tables and store		
		Collins has better access to lake from campsites		
		Campground has shade		
		Camping proximity to lake, water temp, close to home - easy access		
		Car camping is more difficult at Dark Day and the fee situation is complicated. Much		
		more than the places above		
		Offers a lot of activities		
		Beautiful here but too high rates for group camping		
		The campground setting on the peninsula at Dark Day was really pretty and surrounded		
		by water (camping on the point) had great views		
		Trails/Camping/Fishing/Boating/Mtn Bikes. All around campground		
		Not close enough access to water from campgrounds		
		Shade is great at campsites great water here - scenic		
		· · ·		

	Table 1. (continued)			
Type of Visitors	Theme	Special or Unique		
		Shaded camping		
	Campground	bigger camp stop		
	(cont.)	Able to camp anywhere		
		Much better for camping here		
		These owners are THE BEST!		
		Friendly staff		
		Smaller/more family oriented		
	Employee	Run by US Forest Service not concession		
		Management and staff exceptional here, warm water, incredible. Clean water, clean		
		facilities		
		Easier boating access; Friendly marina staff		
		Warm Water temp		
		Beautiful water here		
		CA's best kept secret; very little boating; blue water		
		Calm beautiful water, camping		
		Most scenic lake for boating experience especially when water is high. Rivals Shasta		
		Lake at high water		
		Clean water, no bugs		
		Better swimming/Lake access		
		Better water here - cleaner, warmer, glassier		
		Bigger areas in the lake. Sustains crowds without being crowded. Waterfalls and		
		coves, more trees		
		Bigger lake, but less family-oriented activities		
Overnight		Best lake ever, great staff. Not a lot of people same friends that come up almost every		
Visitors		weekend. Just a beautiful area		
(cont.)		Best lake of any of them		
,		Best lake!		
		Cleaner water here and clean floating restrooms		
		Clear water, friendly people, great bass fishing		
		Love it, but really rocky, but beautiful water		
	Lake/Water	Been coming since 1980 and it is still "pristine." It is our "little Lake Shasta" but much		
		closer		
		Clean warm water; beautiful		
		Closer, water quality		
		Color of the water, trees, great scenery		
		Color of water		
		Color of water		
		Red dirt Sierra foothills amazing ever changing; Reunion spot for over 10 years		
		Calm the water is		
		Water temp, tree lined, bird watching, waterfalls		
		Not as crowded on water; warm water; nice rangers; water slides! Boat-in camping		
		opportunities		
		On a crowded weekend the lake holds a lot of people		
		Like NBBRs warm water, little choppier during holiday crowds and availability -		
		parking inconvenient for trailer		
		Like no fees here and warm water		
,		Houseboats are cool		
,		I like the fact that I didn't have to pay to launch a boat		
		Great water and no crowds		

Table 1. (cont Type of Visitors	Theme	Special or Unique
		Great water, friendly marina staff, decent campground, beautiful lake/shore
		Great water, Nice and warm
		Great flat warm water, good shoreline camping, less people, clean bathrooms
		Enjoy house boating on lake
		Good water; not crowded; good scenery
		Great Boating great beaches
		Great fees, close to home, beautiful clear water here and warmer for swimming
		Opportunity to houseboat
		Like the water color here close access from here
		Really like this lake the best overall - Boating/Lake/Marina/Camping/Quiet. The staff,
		ease of use very much personal touch. Great customer service - feel very welcome and
		accommodated
		Quality and temperature of water/reservoir
		We like NBBR facility for access from Auburn. Clean, clear warm water, scenic quality
		We love the beauty of the lake and that when we stay there are not a whole lot of
		people on the lake. Also, seeing bald eagles is a special treat
		We love the water here - good temp, open lake
		Very spacious lake, ease to get to, lots of coves
		Warm water being
		Lack of access to water from campsite Warra water lake (various Tahas) along beautiful, pagesful, able to bring our dog tent
		Warm water lake (versus Tahoe) clean, beautiful, peaceful, able to bring our dog, tent
		Camping Note the control of the con
0 11		Not too crowded on a beautiful weekend
Overnight	Lake/Water	Warm, beautiful water
Visitors	(cont.)	Glassier, like the finger coves
(cont.)		Good for water skiing
		Water color, Kokanee fishing, wildlife
		Water is beautiful
		Water is calm so not as much chop as at Folsom. Warm water for swimming
		The water is warm and beautiful color of aqua marine blue. The weather the view of the trees
		The water is so beautiful, the surroundings are awesome. Just really pretty!
		Upper areas of lake are great for kayaking, especially for a larger lake.
		Nice scenery/Water seems clean and beautiful color - Love that
		Nice to use jet skis here
		Love the lake - beautiful large and open not too crowded good because bays to play
		swim in
		Love the water color/view upon arrival - excellent scenery/lake
		Lake is best
		Lake is bigger/different
		Lake pretty, but Shasta's bigger appearing
		Lake, camp access reservations, price
		Sandy beaches, clear water, proximity
		Shasta is bigger, better full hookups at Shasta. More expensive and you don't get what
		you pay for here. Prefer Shasta
		Primary - houseboat
		Pretty water, warm water, flat water
		No houses or docks on water's edge
		No launch fees, love the warm water, prefer NBBR for these reasons

Type of Visitors	Theme	Special or Unique
		Beautiful water, everything
		Beautiful water, very pristine, nice people @ marina
		Beautiful water, wildlife
		The only ramps and/or docks are public. No private land or docks or ramps on the lake
		The pine forests and river recreation opportunities (fishing, canoeing, swimming etc.)
		Kokanee fish
		Our beautiful clean rivers and lakes especially Bullards bar. Wildlife is truly amazing
	T 1 (TT)	The best waterskiing lake I have ever been on. We love the Schoolhouse Campground.
	Lake/Water	Large sites, plenty of room between sites, large parking pads. Love it. We stay 3-4
	(cont.)	nights, 3 times during the summer. We ski at Bullards Bar almost exclusively. Lake is
		amazing during drought years.
		water flat and warm
		Abundant clean, fresh water; Eagles (Bald); Broad leaf evergreens
		Access to lake is better at Pollock Pines. But more scenic and bigger at NBBR
		Safer, better, warmer water
		Quiet and relatively unknown
		Quiet coves; Smooth water; Few people; No development
		Less expensive for launching facilities, proximity to home
		Easier access to home for us to camp here at NBBR vs. other campgrounds above
		Just moved to area
		Location
		Location, no nearby population centers, no launch fee
		Location; Better camping and shoreline
Overnight		Close to home, clean lake, Sheriff's Dept is very nice
Visitors	Drovimity to	Close to home. Flush toilets. Party boat. Large camping area.
(cont.)	Proximity to Home	Close to home. Neat clean and responsible marina operations. Great swimming or
		fishing water
		Close to home; Warmer water
		Close to home; Water cleanliness and temperature; Easy availability - not crowded on
		water
		Closer to home
		Closer to home, better elevation for heart problems, like the warmer water here.
		Proximity to home, love the lake and the campground
		More accessible here. Hermit Valley needs ATV access.
		Trails along roads/reservoir; Side tie space rental
		Great mountain bike trails. Good water
		Trails good; Bathrooms good
	Trails	Trails not marked or maintained
		Trails, Cleaner water
		Really nice hiking trails here
		Hiking; Trails; Swimming
		Trashcans/Bear boxes better here; Fewer fees here
		Lower crowds at NBBR
	Wildlife/ Scenery & Peacefulness	Tree lined shores, beautiful! Clean water, warmer waters nicer coves to explore, great
		marina, nice people. Have been coming here every summer since 1989. Clean
		campsites.
		Trees, free launch, lake, scenery
		Unique due to mtn. biking 4 season trails very desirable
1		Beautiful scenery, great water, great temps

Table 1. (cont	Theme	Special or Unique
V 1		Beauty is spectacular
		Very diverse reservoir, love this place
		Very pleasant here
		Lots of nature, trees; beautiful reservoir
		Like the fact that it is not crowded
		Like the trees
		Limited shore access (boat only) makes the lake less crowded
		Less crowded
		Less crowded camping, water clarity, reasonable fees, good facilities, nice staff
		Like all the trees and nature, not commercialized
		Like forest, water quality here, less crowded better camping, more relaxed.
		Like National Forests and feel freer to participate in varieties of activities- less
		restrictive here
		Heavily wooded shoreline, calm waters, nice campgrounds, close to home
		High mountain feel near valley
		Quiet, great for kids
		Top 2 pick due to scenic qualities, beauty
		Quiet, very nice
		Sweet little spot, less tourists
		Lack of residential homes on lakefront. Feels more wild/natural
		Lake and surrounding scenery are beautiful. Love the group sites at Hornswoggle.
Overnight	Wildlife/	Waterfalls, beautiful color
Visitors	Scenery &	fewer crowds
(cont.)	Peacefulness	Smaller than Shasta
	(cont.)	Quiet water and clean and clear. Clean campground
		Quiet, friendly family-oriented feel. Best waterskiing in CA.
		Pristine and beautiful
		Great scenery with large trees/mountains and waterfalls; Boat in only campsites = awesome
		More relaxing and affordable to camp at NBBR. Better for group camping and more
		adequate restroom facilities - more accommodating staff
		Love Oregon Creek; NBB has turquoise water; Woodsy
		Love the forest-style camping; especially as it heats up
		Love the high enough for pine trees elevation but normal water and awesome clear
		water - easier to get kids on skis when water is warmer. We prefer boating here to
		anywhere for our family
		Beautiful scenery
		Natural beauty, quiet, clean - out of the way
		Natural beauty; -Boat in camping opportunities and added challenge to camp
		NBBR is 2nd best. Shasta is the best. NBBR is best in spring and fall but usually too
		crowded in summer months.
		Love coming out Friday night, finding a beach area, putting a pop up tent and all our
		gear and leaving it for the entire weekend. Makes it much easier and pleasurable.
		How big it is, good for wakeboarding - beautiful scenery Stompada is closest for access: Almonor has more amonities. Like NPPP heat for
		Stampede is closest for access; Almanor has more amenities, Like NBBR best for
		water, warmth and low crowds

Table 1. (cont Type of Visitors	Theme	Special or Unique
		Everything seems easy - access, no crowds
		Marina access/Picnic areas
		NBBR is better because it is bigger, less crowded, easy access - better crowd here at
	Accessibility	NBBR
	recessionity	Not surrounded by homes or lodges, easy access from main roads, very quiet no light
		pollution, clean
		Walking by the reservoir - other trails near here are mostly rivers or through mountains,
		not by a lake
		Bathrooms clean here - better run no-fee launch
		Bullards Bar has the best camping facilities for us when we camp in the summers. The
		spotted bass fishing is better than most other lakes in Northern California.
		Dogs get good runs in here - more exercise
	Facilities	Great areas for camping. I love how nice the water looks, a blue green look and Kokanee fishing is the best
		Nice picnic areas with barbecue, jumping ropes in the water, clean toilets
		Not as many people lots of open shore for picnic Great facilities. No charge!
		Small usage as a whole. NO charge. Please keep it that way compared to some
		Year round use - many areas to explore - several inlets for kayaking and exploring
		Alabama Coosa bass!
		Big spotted bass
		Fishing only well in winter/spring. Summer too many water skiers and jet skis. Can be
		rowdy at times.
		Flat water on river - good fishing
D 11		I have seen our bass population grow in size and numbers over the past 20 years.
Day-Use		Bullards Bar is a unique, beautiful lake with eagles and other wildlife making any trip
Visitors		special - catching fish is an added bonus.
		Kokanee fishing
	Fishing	Large size of spotted bass
	1 isimig	Large spotted bass
		Large spotted bass; free launching/parking
		My husband likes to fish. Boat ramp is wide and beautiful. Lots of parking. The lake
		is deep aqua blue very pretty. It's very large. It has camping opportunities. Has
		amenities like store, bait shop, bathrooms, complete marina. We like no fees!
		No fee; low boat traffic; great fishing and times; beautiful views
		Population of large spotted bass - which seems to be declining?
		The fish Winter fishing is the best. The size of the spotted bass bigger and more plentiful in late
		fall and winter.
		Always flat water to ski on.
		Beautiful lake - close to home
		Beautiful lake - close to home. The water is warmer than most lakes in the area. No
		launch fees.
		Beauty of lake, shade at campsite
	Lake/Water	Best lake
	Lake/ Water	Best lake - smoother water
		Best water, prettiest; not too large or too small; just right
		Calm water; No hassles; Smooth water; Pristine
		Great lake
		Great lake for boating
L	I .	·

Table 1. (cont Type of Visitors	Theme	Special or Unique
		Great lake, fun mountain bike trail, danger level of the Bullards Bar trail, it is in need of
		some safety maintenance.
		Great launch ramps and docks/good parking. FREE PARKING and launch. Great
		bathroom facilities.
		Excellent water skiing
		Few bad windy days on lake. Great camping
		For summer - warm water to swim. Otherwise I only fish: north fork opportunities and
		now bass
		Free boat launch, less people
		Free boat launch. free day use, large, beautiful
		Free boat launch; Kokanee
		Free launch ramp is very special here
		Grand view of dam, lake, boats even the spillway. Lovely dam/lake overlook.
		High mountain lake with Kentucky spotted bass; Clear lake; Beautiful scenery
		Love that we can boat, ski, hike, fish
		Mostly covered lake ride
		Nice local lake trail "flowy"
		No lake speed limit during off ski season
		Own a slip here at CC boat launch so don't go anywhere else
	Lake/Water	Size of lake, water is always warmer than most lakes, boat camping, the trails, free to
	(cont.)	launch
	(cont.)	The Bullards Bar Reservoir is clean with fewer people to compete for swimming spots.
		It is large enough to not feel crowded.
Day-Use		The lake is low in mountains very deep clear water. Great fishing low boat traffic,
Visitors		clean bathrooms
(cont.)		The size of lake
		The water
		They are all beautiful, but BBD isn't the best place for just swimming, because of the
		power boats. The only place designated for swimming is hard for a handicapped
		person to get to.
		This lake has the longest spotted bass in northern CA if not the best in the nation
		Warmer area
		Water color and clarity excellent here!
		Water is so beautiful
		Water size of lake, view
		Water smooth, not crowded
		Water surface condition, high mountains keep a majority of winds off surface, nice
		launch ramps, plenty of parking, fishing is pretty good here. (We catch and release).
		Water temperature always perfect here. More relaxed atmosphere - due to no fees
		easier to enjoy/better atmosphere
		Water unique, camping not good
		Close, free, huge lake, great scenery
		Closer drive for day use
		Closer to home
	Proximity to Home	Closer to home, clear water here, convenience
		Convenience, facilities, location
		Distance
		Distance from metropolitan areas
		Near home

Type of Visitors	Theme	Special or Unique
	Proximity to	Near home, big lake, lots of room and most of all free!
	Home	Proximity, good fishing, big lake, not crowded
	(cont.)	Relatively close by
		As long as it remains undiscovered
		Beautiful area not many people free play
		Beautiful place; Quiet; Fingers/coves are good
		Best scenic area
		Better scenery - Really beautiful here
		Birds, water color and temperature, size, free access, clean floating outhouses,
		interesting shoreline for exploring, water quality (relatively clean), close to home.
		Clean area - where disc golf would fit into this forest without changing the forest
		Clean, beautiful area
		Dam, scenery, boat launch
		Day use area goes away; Scenery, lack of beach
		Floating toilets, the beautiful scenery, eagles etc. This lake is much more "untouched"
		seeming than the others. Not as crowded on weekdays. The spotted bass fishing is
		excellent too
		Gold
		It is very peaceful
		It's a beautiful area and enjoyable, clean etc
		Lack of other people
		Less developed which is nice
		Like it here best
Day-Use		Like no fees here, no crowds and clean water here
Visitors		Lush forest environment
(cont.)	Scenery/	Mature forest; Habitat diversity and wildlife abundance
,	Wildlife &	More peaceful - more locals
	Peacefulness	Nature is gorgeous here!
		No comparison - natural beauty here
		Not crowded this time of year. Water clarity great in winter too stirred up in crowds
		Not too busy
		Not very populated this time of year. Closed for camping, but still open to the public
		for recreation day use. No day use fees.
		Quiet (sic), not many people
		Quiet and not crowded
		quiet low use area for fishing, relaxing; Other places I go are much busier and crowded
		Quiet, refreshing, crisp
		Quietness of trails when there are NO motorboats roaring on the water below
		Pretty
		Rocks, sand, geology. Non-commercial aspect.
		Rocky beaches make it difficult to get in here
		Out of the way, well maintained, quiet, beautiful setting, historic bridge
		The awe factor, unique gift of nature
		The best place to dredge for gold. We hold a 1/4 mile claim below dam area, has great
		access. A great place to go. (Please open dredging again.)
		Scenery amazing Secluded location Peaceful. Only read access to Bullards Lake besides the marine and
		Secluded location. Peaceful. Only road access to Bullards Lake besides the marina and
		Dark Day. Very unique. It is our only recreational opportunity on the west side of this
		reservoir.

Type of Visitors	Theme	Special or Unique
		Secluded, nice and private, we walk here from home - live very local
		Untouched and fabulously gorgeous
	Scenery/ Wildlife &	Very clean, quietfun!!
	Peacefulness (cont.)	Very good mushroom area!
		Very quiet and beautiful waters!
	(cont.)	Very scenic
		Wild mushrooms can be viewed and caught on camera.
		Beautiful trail, shaded. Nice place for summer especially
		Beautiful, quiet and the trails are quiet. They are close to my home.
		Being able to ride mountain bikes in a wooded environment and swim in a lake is rather
		unique. Trails designed with mountain biking in mind is not unique, but less common.
		Easy stop when biking
Day-Use		Great trails year round, cool in summer
Visitors	Trails	I enjoy the gently rolling single track under a forested canopy
(cont.)		Like year-round trails here
		Likes low trail use and traffic, close to home, variety of flora and fauna, wildflowers,
		love the forest
		Love the well shaded, really nice trails and well maintained.
		Nice late fall and winter hiking. Usually below the snow zone.
		The distance and the linking of the trailsthe beauty of the lake
		The diversity of biota along the trails.
		Trails are mundane, but close to home
		Trails are rolling not too steep, or not right up then coast down situation. Views of the
		lake and larger views of forest.
		Variation in bike trails
		Vegetation on trail is lush and unique; Less populated
		Well maintained trail along/above reservoir shoreline. Very nice picnic area amenities.

Facility Conditions

Table 2. Types of facility conditions noted as unacceptable by visitors to New Bullards Bar Reservoir.

Type of Visitor	Theme	Unacceptable Facility Condition
	Boat Launch/ Dock	Courtesy dock too small and people leave their boats unattended
		The dock is great but it needs warning signs addressing the heat - no bare feet or animals
		the surface is too hot
		Campsites are too small and not enough parking - some of our group left early because
	Campsites	they felt cramped. Bathrooms smell and are dirty.
Overnight		Campsites stacked on top of each other; Restroom is bad/old need new one
Visitors		Drive through on campsite 16 or 17 at schoolhouse narrow lined with big boulders
		making it difficult to pull vehicle with trailer through. Very sunny in afternoon
		Inconvenient for check-in fir campsite; rates higher than anticipated
		Kind of close together campsites; put lime in bathrooms for odor
		Need new fire rings/grills old and poor shape
		Need new grills and food lockers at campsites

Type of Visitor	Theme	Unacceptable Facility Condition
		No BBQs allowed - unable to cook food; Toilets no paper, dirty; Low level of lake,
		brush in lake, difficult access to site, no trail!
		unlevel campsite
	Campsites	Would be nice to be able to unload and load closer to campsite. Would like to have
	(cont.)	showers and ability to wash hands.
		Non potable water at boat access sites makes for strenuous camping and no trash service
		Not able to have fire
		Need locks on food storage lockers
		No food storage lockers; Bathroom smelly
	Food Lockers	One of the food storage lockers has a leakage problem #19 site
		Would like a larger food storage locker, newer picnic tables and larger parking spot at campsite
		Boat ramp parking - shoreline campers should be required to park in overflow since they
		aren't pulling in/out. Also would like to see shoreline camper loading dock to keep
		flows smoother.
		Boat ramp parking area - need more space
		Boat ramp parking area bathrooms are close to unacceptable
		Boat ramp too narrow
		Larger parking spur size; Lights in bathroom
		More parking near boat launch lights in and around bathrooms
		Need closer and more single vehicle parking area
Overmisht		Need much more parking - specifically for boat trailers, boater vehicles
Overnight Visitors	Parking	No truck/trailer parking available by dock
(cont.)		Not enough boat ramp parking
		Overflow trailer and vehicle parking long distance from launch. No organization at
		launch with inexperienced and rude boaters taking too long and using too much space on
		ramp. Pit toilet restroom extensive odor and overrun by flies.
		Parking and accessibility are inadequate at boat ramp
		Parking at boat ramp was a little challenging
		Parking site too small
		Somewhat difficult to park boat trailer with the boulders at campgrounds; Dark
		bathrooms; Yellow-jackets Too many vehicles parking on ramp
		We had two cars yet only one was allowed to park near campsite and it made
		loading/unloading difficult
		Would like slightly longer parking spur size and shuttle from ramp parking area
		Broken tables and not enough for group site, trash is too far, parking is too steep, trailer
	Picnic Areas	parking too steep
		Awkward walking through other campsites to access restrooms. Smelled AWFUL! Had
	Restrooms & Showers	to hold breath to use.
		Bathroom needs trash bins
		Bathroom was fine, but toilet paper difficult to un roll, use
		Bathrooms had strong odor that came over when we were eating. Yuck!! Long walk and
		limited parking, we were hoping for the tram to run.
		Bathrooms were nasty!!! More so than usual.
		Bathrooms were the worst I have seen in the past five years!

g rodents ar); [Restroom] ach ramp parking is oats trash can in ugh toilets per
ar); [Restroom] ach ramp parking is oats trash can in
ar); [Restroom] ach ramp parking is oats trash can in
ar); [Restroom] ach ramp parking is oats trash can in
ar); [Restroom] Ich ramp parking is oats trash can in
och ramp parking is oats trash can in
ich ramp parking is oats trash can in
och ramp parking is oats trash can in
oats trash can in
trash can in
ugh toilets per
ugh toilets per
ated restrooms 5]
way to dry hands.
Food lockers
liday weekends
Trash receptacle
eptacle that was
op people from
et paper for almost
let paper for first 2
ss with filth, as r paint. Very dark
ity with out of
could get away
<i>5</i>

Table 2. (cont	Theme	Unacceptable Facility Condition
		Smell bad, even when nearby
		There needs to be flushable toilets @ Hornswoggle sites. Lighting also.
	Restrooms &	Toilets need more chemicals
	Showers	Uneven bathroom placements (a cluster of 4 group sites only has 1, whereas a single
	(cont.)	group has its own); Lighting in bathrooms at night
		Unsanitary, feces on the stall early on in the day
Overnight		Vault toilets - campsite #6 stunk very badly. No trash receptacles
Visitors	Shading	Too shady. No sun. Parking spots small for truck and trailer
(cont.)	Shading	Inconvenient to walk garbage to other more remote dumpsters - nasty floating restroom
		It would be nice to have trash bins actually on the beach
	T1-	Most of the trash receptacles were locked
	Trash	
	Management	No trash bins. One locked and out of order; Lights in restroom would be nice.
		Specifically add trash cans at dam overlook area
	1	Trash can was difficult for shorter people to use could use in-camp trash holders
		Campsite not easily accessible
	Accessibility	Gate open for use down below rec area
		Hard to walk uphill to boating access
		Boat ramp needs closer parking/shuttle
		Courtesy dock blocked Dock needs to be longer - too many people tie boats up and leave to park trucks.
	Boat Dock &	Blocking area to launch boat!!
	Roads	Landslides and washouts on trail
	Koaus	No ramp - hard on people over 50. None! [written next to courtesy dock]
		No room to load boat on trailer if people tie boat down on loading side. No one
		supervising it.
	Fees	Too expensive to camp
	Parking	Camptonville TH not well marked and minimal parking
		Even disabled parking too far!
		It's nitpicking - There are un-trailered vehicles in the parking areas. And some
		discourteous boaters hog the docks.
Day-Use		Not enough parking. Long walk uphill to cars.
Visitors		Note: parking closed but a few spots available at entry at locked gate
		Parking lot bathroom at Vista Point is always disgusting!
		Person parked a care without a trailer in the handicapped trailer space. Handicapped
		vehicle and boat with trailer could not park in suitable spot.
		Moran: need picnic sites; need food storage locker while out on the water; need potable water source; need small courtesy dock. Moran Rd. could easily be developed for a boat
	Picnic/ Food Locker	launch/parking like Dark Day.
		More food lockers; More trash receptacles
		Would like to see picnic table area
		Dark Day are stinky and flies
		Floating restroom not on the lake in winter
		Need to have some [floating restrooms] out all year
	Restrooms	Never saw floating restroom
		Pit toilets are always funky there is no getting around it
		Remove scotch broom from trail!
		Restroom - locked
		Restroom "PU" need to be cleaned/pumped

Table 2. (continued)

Type of Visitor	Theme	Unacceptable Facility Condition
	Restrooms (cont.)	Restroom at Dark Day was smelly, felt dirty, dark inside, no soap to wash hands.
		Restroom had not been attended to in same time people had made a paper mess
		Restrooms were very dirty and smelled horrible!
		Smelly dirty no place to wash hands
		The restroom; had no toilet paper and needed to be cleaned badly, it smelled awful. The
Day-Use		floating restrooms were not out on the lake, we always use those when fishing.
Visitors		The restrooms and dumpsters at Dark Day need service
(cont.)		Garbage bins x3 were locked - people just toss their beer cans and daily garbage
	Trash Management	No trash cans nearby
		No trash receptacle at Camptonville TH
		Trash in parking areas, in camping areas and trails
		Trash receptacles all locked, no trash receptacles available. Courtesy dock not in water.
		Floating restrooms not in water

Access Conditions

Table 3. Types of access conditions rated as unacceptable by visitors to New Bullards Bar Reservoir.

Type of Visitors	Theme	Unacceptable Access Condition
	Road Conditions	People with conditions or disabilities (back, knee, epilepsy) have difficulty getting to shoreline
		Sharp rocks too close to ramp area and parking pavement
		Shoreline hard to access; need more maps/signs for camping
		Site spurs only need more width
		Dangerous hike to get to shoreline
		Hard to find for first timers
		Hard to see at night a little confusing
		Main highway - no signs
		Need better signage to marina or more warning to turn in, not clear.
	Signage	Need better signs to marina office
		Need more signage to campground between Emerald Cove and Schoolhouse camp
Overnight Visitors		Not enough signs - not enough lighting to see signs. Come in LATE hard to find campsite
Overlinght visitors		Signage to Bullards Bar from E21; Warning to put food away at campground
		Signs/mirrors in campsites on curvy roads at night getting to facilities - cannot see even in
		day, tricky
		The signage within the campground does not tell how to get to the trail. The trail is not
		for young children, wagons, strollers etc. This should be listed as a warning. It should
		also be posted that the trail does not go to water.
		Would be beneficial to have a site map posted on the board when you enter the
		campground
	Trail Conditions	Need to repair washout of BB Trail
		no street lights in or around bathrooms, main roads thru camp
		No trails to the water from this campground
		Paved bike trail
		Trail closed. No signs near my site to indicate trailhead

Type of Visitors	Theme	Unacceptable Access Condition
		BBTH south from parking lot is closed
		Handicapped parking could be better used/organized/marked
		Handicapped parking signage could be better
		Poor roads on far side of lake
	Road	Prefer less pavement = less people!
	Conditions	Road is too narrow where new kiosk is located - large boats coming in have trouble -
	Conditions	needs to be widened.
		Road needs to be cleared to drive into lake
		Road to ramp too narrow if you meet oncoming vehicle.
		Should pave road all the way down. Should clear blackberries on both sides of road
		Very tight curves into Dark Day, but I understand the problem.
		Broken [sign] around trail head toward break of trail from Forest Service road
		Mountain bike routes have very small signs. Old wood signs. A brochure/map for
	Signaga	mountain bikers should be available.
	Signage	No signs
Day-Use Visitors		Signage hard to see at TH
Day-Osc Visitors		Some signs need to be repainted on the foot trail - Eight Ball
	Trail Conditions	Dark day trails/roads narrow for bikers to share. Water level low makes it more
		dangerous. Storms/debris makes trails dangerous - needs maintenance
		Fix the washout! We rode on Marysville Rd when forced off trail - didn't know before
		we got here either.
		Foot trail to upper lot at Dark Day could use help
		I use hiking trails too they are great
		If not fixing trail, change signs to indicate
		Moran: need trails to shoreline and around shoreline. Desire a trail from Moran Cove to
	Conditions	Emerald Cove Marina.
		Need hiking trails around entire lake!
		No trail around from day use area. Only need about 1/4 to 1/2 mile trail to a number of
		fishing access locations
		There were a few downed trees on the trail toward the dam but we did NOT expect
		perfect conditions as it is winter
		One trail due to a slide

Information Resources

Table 4. Types of information resource-related conditions rated as unacceptable by visitors to New Bullards Bar Reservoir.

Type of Visitors	Theme	Unacceptable Information Resources Condition
		Could use self-serve map option
		Deceptive picture of parking spot site on website - looked much bigger online -
		otherwise great
	Maps and	Didn't see any of this information
Overnight Visitors	Park	Directions to the facility online are very lacking
	Information	Don't see any signage about above
		Map link on website sent us to wrong road
		Maybe book online ability
		Need maps for trails accessible from campground; Trail marking needed

Type of Visitors	Theme	Unacceptable Information Resources Condition
	Maps and	Please put what the fish are biting on from season to season. Water temp.
	Park	There was nothing posted/available regarding where to swim
	Information (cont.)	Trail signs not usable
		Better to have reservations online
Overnight Visitors	Reservation	Easier in person to make reservations. Don't appreciate the extra \$7.50 online fee.
(cont.)	Reservation	Would like to reserve sites online rather than calling in at only open hours - Little Grass
(cont.)		Valley has this capability
	Rules and Regulation	As a camper, there must be an acceptable line of behavior we must adhere to. There must also be consequences for behavior falling below that line. Since there are no posted or defined rules (that if broken) a camper is asked to leave, those inconsiderate campers don't know where that line is and no
		Let people know it is more boaters lake, not set up for shoreline use
	Maps and Park Information	Don't see much signage
		Need to post better signs for bike trails and map and information for biking related information. Other than that it was wonderful.
Day-Use Visitors		Not very easy to find accurate information
		Should be more specific information at local trailhead especially flora and fauna as trail
		environmental education/outreach
	Rules and	Looked for information. Inquired at Ranger district in Camptonville but isn't open on
	Regulation	weekends

Safety and Risk

Table 5. Why visitors did not feel safe at New Bullards Bar Reservoir.

Type of Visitors	Reasons of risk
	2 men climbing on top of very steep shoreline throwing boulders down into water
	2 straight nights enduring crude, vulgar, loud alcohol fueled yelling crowd which was 30ft behind our tent felt
	extremely unsafe. When politely asked to watch their profanity, we were barraged with even more profanity and
	disparaging remarks. A crowd consisting of people from 5 surrounding sites were wildly out of control
	Apparently some kids were beating up cars but we were at willow glen so missed it: according to the 12 am police
	wakeup call
	Bears in previous sits so picked new site this year
	Boaters not aware of courtesy and safety in narrow areas
	Boating near Frenchy Point depth finder located dangerous object in 5-10 feet of water but no markers. Could have
	caused major boat damage!
	Boats coming too close to our kayaks
	Broken glass, black widows on picnic tables
	Construction getting here - roads crowded
Overnight Visitors	Dark bathroom at night
Overnight visitors	Dogs off leash
	Drunk drivers and boaters
	Drunk in men's restroom created a disturbance for group; 2 teenage boys entered women's restroom too
	Dumpster divers were scary looking characters. Shouldn't be tolerated at campgrounds.
	Heard gunshots at night in Schoolhouse Campground - really scared us
	Houseboat moored on campground shoreline with multiple ropes to shore that made shore access difficult and unsafe
	I got rod
	I would say almost 50% of the boaters and PWC users did not follow the rules i.e. counterclockwise direction,
	traveling to close to someone being towed.
	Inconsiderate jet skis/boats speeding not being aware of others, unsafe driving
	Jet ski cut off our boat when pulling a skier
	Jet skier doing zig zags in our boat space
	Jet skis too close to boat and skiers/wake boarders and would use our wake to jump only 20 ft from boat
	Jet skis too close to our boat and at high speed

Table 5. (conting Type of Visitors	Reasons of risk
Type of visitors	Lack of boater etiquette especially with jet skiers
	Manhole cover near campsite thin and falling apart - animals and small children can fall in
	My own safety because of what the campers in 21 and 20 said
	Never have in 32 years
	·
	No showers, dark bathrooms
	No, that is why we like to come up late in the year most of the knuckleheads are gone
	Occasional PWC issues too close to kayaking in narrower areas of reservoir
	Only one speeding boat came very close while pulling a tube
	Other boaters
	People unloading camping gear on boat ramp
	People walking through campsite to get to bathroom from a safety perspective felt could be easy for theft/vandalism
	Poison oak
	Random person (no shoes, no light, no camping accessories) came to site at 11:30pm and wandered through campsite
	- introduced herself as Emily
	Russian camper with bow and arrow and knife
Overnight Visitors	Shorelines are deceptively steep for getting in/out of kayaks. Also campgrounds appeared to have excessive dead or
(cont.)	diseased trees standing - could be a liability
	Site size
	Some people have no clue on how to operate boats and PWC. They do not know the rules or lake protocol.
	Steepness of banks on trail
	Stupid boaters that don't know the boating and waterway laws. I was pulling a wake boarder fairly close to the shore
	and 2 boats cut between us and the shore
	The road was very slippery around the bridge on HW49 crossing over the south Yuba river around 8:30pm
	The water level was low it made it difficult to reach with younger kids
	Too many boats
	Too many boats on the water
	Vehicle stolen - undesirables driving through campgrounds (possible theft of equipment and/or ford and personal
	items)
	Very moderate risk from a boater on the lake that was aggressive coming in and out of marina area
	Wake setter boats create dangerous situations for smaller boats because of the ridiculous waves they produces
	We took the stroller and wagon down the Schoolhouse trail and it was so narrow with drop offs that we were scared
	for our children's' loves
	Website sent group on Old Oregon Trail and was dangerous for vehicle with boat
	A fallen tree that had removed part of the trail, but was not hard at all to move around danger.
	A lot of wood in places on the lake. Boat hazard
	Bullards Bar trail has given way in several locations and is very narrow on steep hillsides (our choice to ride it
	because it is challenging).
	Collapsed trail at two points around the lake
	Crossing ravine/washout
	My friend fell on rocks at the bottom of the trail and hurt her back. We had been sitting on rocks for lack of bench.
	No restrooms
Day-Use Visitors	Our boat ran over a log that we did not see.
Buy Cae Vianois	Previously, yes, but this trip all is well
	Riding on the trails, trails need trimming. Trees VERY dangerous trails
	Shallow water not marked
	Some islands just under water not marked Sometimes debris on trails is difficult. Dogs off leach are worrisome. Storms keep me away because of falling traes.
	Sometimes debris on trails is difficult. Dogs off leash are worrisome. Storms keep me away because of falling trees. The problem of least dogs can greate problems. They seem pit bull dogs at this leasting. Secret
	The problem of loose dogs can create problems. I have seen pit bull dogs at this location. Scary!
	Trail erosion caused my son to crash on his bike injuring his shoulder and neck.
	Washouts and landslides on trail

Table 6. Locations where respondents felt at risk at New Bullards Bar Reservoir.

Type of Visitors	ions where respondents felt at risk at New Bullards Bar Reservoir.	
Type of Visitors	Bridge on HW49 crossing South Yuba river and the road around the South Yuba River canyon	
	Camp parking lot	
	Dark Day Boat Launch area; Hornswoggle Group CG	
	Dark Day CG - Site D3	
	Dark Day group picnic shoreline and water	
	Hornswoggle Group CG	
	Hornswoggle Group CG - Manzanita campsite	
	Near boat launches	
	North Yuba River arm	
	Not knowing lake rules, dangerous driving (too close)	
	On road directed by website	
	On the lake	
	On the water	
	Particularly near boat launch	
	Restroom	
	Roads to campground	
0 11.77	Schoolhouse & Bullards Bar Trails	
Overnight Visitors	Schoolhouse CG	
	Schoolhouse CG - Site 46.	
	Schoolhouse CG Site 45	
	Schoolhouse CG Sites 21 & 20	
	Schoolhouse CG; Dark Day Boat Launch	
	Schoolhouse Trail	
	Shoreline at Dark Day	
	Shoreline of Mardrone Cove boat-in campground	
	South/southeast area of reservoir	
	The whole lake	
	Trails down to shoreline	
	Zone 1/marina	
	Zone 10 & 11	
	Zone 2 & 4 boundary	
	Zone 6	
	Zone 7	
	Zone 9	
	All trails, but especially Bullards Bar Trail near schoolhouse & Dark Day	
	Between bottom of Rebel Ridge and Eight Ball after boat ramp	
	Bottom of Bullards Bar Trail by water near Sunset Vista Point	
	Bullards Bar Trail below Dark Day	
	Bullards Bar Trail near Willow Creek	
Day-Use Visitors	Long point extending from bank on right side heading up. Zone 7.	
	Moran Road Day Use Area	
	Near Schoolhouse & Dark Day	
	Old school house trail	
	River arm and main lake	
	Yuba River	

Additional Visitor Comments

Table 7. Additional comments about visiting New Bullards Bar Reservoir.

Type of Visitor Boat ramps/lake access from schoolhouse Dark day overflow parking is way too far away, too steep and incompart tiring. Dark day boat launch should close. Disorganized, people of	onvanient. So hot and
Dark day overflow parking is way too far away, too steep and inco	onvenient So hot and
	onvenient So hot and
tiring Dark day hoat launch should close. Disorganized people of	mvement. 30 not and
tiring. Burk day boat launen should close. Bisorganized, people d	don't know how to
launch - such a hassle at launch. We did not return!!	
Had a great time as always. Keeps us coming back year after year	:! Access to Garden
Point (16/17) is extremely strenuous. Better access after this point	t would be very nice.
I am a disabled retired peace officer there needs to be MAJOR im	provement to disabled
trailer parking at Dark Day boat ramp - more spaces!!	
I had a truck and boat and was told to park in [unreadable] parking	g and I got rods
I would like easier access to the lake	·
Accessibility/ Keep up with mountain bike trails!	
Parking Larger sites for trailers and trucks; Road width for boats and traile	rs: Need dump station
More access to boat slips. Reservation system highly inadequate -	
hours away to ensure group campsite made - in person, unreasonal	-
More supervision at boat launches. Better muscle inspection.	
The area is beautiful and the dam is amazing. Looks like a mini Ho	oover Dam We love to
drive up HWY 49 and then take Gold Lakes Road and go back do	
Were sad this time because we brought out of state friends and cou	
due to Gold Lakes Rd. being closed. Had to settle for a trip around	
Longer trip but just as beautiful.	a Lake Tanoe instead.
Tram service really missed this year	
Would like my vehicle parked closer to campsite for security reason	one Nice place overall
Overnight Appreciate trails and accessibility allowing dogs.	ons. Trice place overall
Visitors Appreciate trains and accessionity anowing dogs. At time of low water need to inform people about proper ramp/lau	unch atiquatta
Bad boating courtesy at launch. Speeding down ramps witnessed	
another vehicle this weekend.	a woman enpping
Bear bin works great! [Surveyor's note - Campsite had evidence of	fadult haara navying
and scratching at their food locker - photo evidence taken. One of	
growling and scratching from tent closest to fresh prints area]	these campers heard
Best campsite for our group. Lake access for kids only challenge	wa'ya facad
Best place we've ever been. More flat spots for tents in campsites.	
Campfires when not allowed. I have had to remove human feces f	
_	
Boat Launch/ bouseboat so that I could walk my dog on shore. This is NOT acc	eptable. Shore camping
Should be stopped completely unless it is better regulated.	m of vioton homo
Camping fees excessive; This lake is awesome, warm like the tem	_
Campsite area could be more level; Better posted signs at boater so	arety/now to interact
with other boats/kayaks etc.	
Campsites open longer/year round	,
Don't put in more resources for RVs - we like the the camping is le	
Dump stations and RV campgrounds with full hookups; People sh	ould observe direction
of traffic flow within Schoolhouse CG	
Fix trail washout!	
Four years ago we experienced a punctured gas tank and gas theft	
concerns - we're more nervous! Camping fees seem high for amen	_
I would like to see a later quiet time in the group camp areas. Get	_
[doesn't leave] enough time once dinner is done to relax and enjoy	the group's company

Table 7. (con Type of Visitor	Theme	Comments
		More hookups; -Showers at campsite would be nice; -Curious if the bathroom in
		Manzanita is the only one for Hornswoggle as they have other campers walking through
		the area to us it.
		Please remove stumps in campsite
		Prohibit shore camping except in designated areas such as Garden Point. Shore campers
		are mostly loud and do not follow the rules. If shore camping is continued it must be
		regulated and policed better than now and in the past. Most do not have permits or
		sanitation facilities.
		RV camp sites on water/shoreline; Better signs @ shoreline camping options for safety
		etc.
		Saved spot for houseboat owners; wider launch ramp; current owners are fabulous and
		crew
		Shoreline camping could be MORE regulated. I have seen many campsites being used
		without a permit or the required port-a-potty
		Some of the campsites could be more level; some of the decorative rocks on the sites make
		navigating trailer hard; lights in bathrooms would be nice
	Boat Launch/	This was a very pleasant campground, well maintained. It would be nice if there is lighter
	Campground/	in the bathroom at night. Over all, it was an amazing campground!
	Trail	Want trail washout fixed. Should be walking trail from reservoir to schoolhouse. Should
	(cont.)	designate farther/specific parking for camp sites boat in since they will be back and forth
	, ,	to vehicles
		We have been camping at Schoolhouse since 1996. We all really enjoy Bullards and the
Overnight		campground. What I could like to see is campground hookups at Schoolhouse and better
Visitors		flatter beaches - this point is nearly impossible.
(cont.)		When first arrived, a large group was overflowing into our campsite. Then it was still too
		large of a group for our neighboring comfort and for the facilities (i.e. bathrooms
		overused, etc.) We had reserved two campsites, only used one, but noticed people
		"squatting" in our empty (and paid for) campsite. Would like to see showers and flush
		toilets at campgrounds and flush toilets at picnic areas with hand washing ability for clean sanitation
		Wider camping pads and more leveling of sites would be nice here
		Would be nice to have steps on shoreline camping area. US Forestry Lakes/Sites are
		much better maintained than state parks. Good cell reception on lake.
		Would like particular trails so you don't come across rattlesnakes. Had to pave own way
		cross-country to get to shoreline from Schoolhouse and Bullards Bar trail and almost
		stepped on rattlers.
		Would really like to see horse camping available - this is prime area for it.
		Dock fees no higher. Great that there are no launch fees.
		Group campsites have excessive fees. Prefer closer camping to water for fishing access
		Keep free launch at Dark Day boat launch. Most important issue for us locals who live
		nearby.
		Keep it free
	Fees	Marina is good/helpful; Good parking (slightly crowded on major holidays); Low use fee
		is very nice
		Mooring fees are high, pump out fees are excessive
		Very reasonable fees to camp here. Really like the more primitive style of camping here.
		Keep it natural and as is.
		Keep it natural and as is.

Table 7. (con	Theme	Comments
31		Would like fees to remain stable. Want to keep kids out of trouble - our group benefits the
	Fees	county - especially at risk kids so help us out. Keep fees at current rates for group
	(cont.)	campers.
		We like it less developed. Has less impact on the area.
		We liked it - we want to come back for longer stay!
		We love Bullards, sometimes to get sites due to popularity. Would be nicer if water was
		higher through August. We come more often. Thanks
		We love it here look forward to next year houseboat adventure
		We love it. It's our favorite place. We prefer any group campsite to #5; the food storage
		lockers and fire pits are very poorly placed, but we were happy to get a spot.
		We love that there is no launch or parking fees
		We love this place!
		We love this place. Keep it a secret.
		We only camp at Bullards Bar. Any improvements would be wonderful and would make
ı		our stay a lot more enjoyable with less work but we will never stop coming here.
		Hopefully the improvements that are planned for the future will not impede our vacation
		stay time.
		Really happy here - come all the time since 2001!
		Nice and quiet this trip!
		Nicer boat shop - live minnows
		Motorcycling so far so good. Great meeting spot with restrooms and place to potentially
		break/have lunch
		Keep this place as is - more stuff = more people!
O		Keep up the great work by providing a safe, clean, and beautiful experience for all
Overnight		It was very enjoyable
Visitors	General	I loved the experience and with a few slight improvements it would be PERFECT!
(cont.)	Positive	We think Bullards is the best. We boat in to shoreline camping though the shore is not as
	Comments	close as it looked. I'm 60 and the 28 year olds were moaning. Everyone loves it and my
		daughter (28) is trying to get her "group" to hit Bullards like we did with so many of our
		friends over the years. Keep doing a great job. [Name withheld]
		We have been coming to Bullards Bar for over 25 years. We have no complaints about this
		beautiful spot in Northern California. We love everything about it - from employees at the
		marina to the gorgeous water and pines to the campfire at night. There is only one thing I
		ask - Please do not change anything We love it!! If you have further questions please call
		[see specific survey for name and ph number]
		Very enjoyable - love the high water!!!
		Thanks for a great campsite!
		Love Bullards - zoo holiday crowds. Called EMC in July, said no idea about bugs at lake.
		Wish I had gotten better feedback from staff.
		Love coming here!
		Love it, Love it!!!
		Love that the lake is close to home. Love the free access and parking. Would not come as
		often if I had to pay.
		Love the marina and picnic tables provided at the dock area. Very pleasant staff!
		Love this campsite, would want to change anything - we typically have a group of 35-40
		and come back every year. Would like to register/reserve Labor Day weekend before
		January but that would only be so I don't forget - maybe an email reminder would help?
,		Love this lake as isplease don't change it!!!
,		Good times as usual at Bullards Bar
		Good times! Good times! Love this place!!

Table 7. (cor	Theme	Comments
		Great lake to camp and relax!!!
		Great lakeHaving a great time!!!
		Great place to take the family! Minus the restrooms.
		Great place to visit - ownership is awesomeLittle self-limiting, in other words - doesn't
		get overrun!
		Great place, fun time. We love it here. Good lake!
		Great times. Been coming here 35 years. Annual fishing with friend's trip.
	General	Don't change anything - love it here!
	Positive	Don't change this place. Love as is.
	Comments	Everything incredible but crowds in busy summer months.
	(cont.)	Bullards Bar is our favorite place to camp. We come back every year because the
	(cont.)	campsites are well maintained and shady. The lake is the jewel though. Beautiful rivers
		and the water is warm. The waterfalls are nice also.
		Beautiful water! We enjoy our stay! Love this lake!
		Love this place
		Love this place, love the price. My favorite lake!
		Love to see kokamee stocking in reservoir
		Website could have better pictures of campsites
		Sherry was NOT helpful about our camping questions. Website maps are not correct. We
		were sent to a dead end road off Purden Road from website. Lights at Schoolhouse
		bathroom very important to our group
		Educational/historical info about project and how it came to be; -Additional boat-in CG; -
Overnight	Informational Materials/ Signage	Premier recreation spot and appropriate use of resources; - Emerald Cove Marina is
Visitors		excellent, helpful, and respectful. Show personal investment in this reservoir and the area.
(cont.)		Better trail signage - length of trail, location etc.; Complaint of amount of mosquitoes
		Great website!! Prefer paying online vs. calling during specified hours - feels limiting and
		less convenient.
		Need to have signs/places for washing dishes
		More single space parking in overflow, some families have 2+ cars; Bathroom
		improvement; Great for the price!
		Swimming areas need to be shown on the map/website
		Would like to know more about the dropping things from trees. Noisy! (in a curious way)
		Would like a dishwashing convenience station nearby. Need better lighting, soap, toilet
	Maintenance	paper, toilet seat covers, picnic tables need to be replaced. Need level sites, too many
		spiders!
		On busy weekends, not enough parking; trail maintenance
		Use HWY 65 on Google to get here make sure camp sites are cleaned /org. between
		campers
		This is my twelfth year here, and I really find our trips to by truly enjoyable. The only
		think I really wish was still here is the camp host. The host really helped to keep some of
		the rowdier groups settled. The sheriffs try to maintain but are really not able to be here as
		much as some campers would like.
		Snack bar/Mini bar at marina; Package deal for water boat rentals
		Provide delivery of ice, water, firewood etc. to houseboat renters or owners and other
	Marina/ Concession Services	supplies (especially ice)
		More convenient ice sales
		It's really awesome to have store with ice, firewood, ice-cream, and gas. Prices are high
		but available. Would like more beach areas - too steep. We love it here!
	<u> </u>	The available. We did not beach areas too steep. We love it here:

Table 7. (con	Theme	Comments
	Marina/	More houseboat buoys needed! Wait list too long. Woodpiles are good for campers have
	Concession	had some in the past. RV dump station, please! Less advertising so can get into
	Services	
	(cont.)	campsites.
		A generous dock employee lent us an extension cord - 100ft. Which prevented us from driving to town? Thanks!! Absolutely professional, caring customer service oriented staff here. Additional shuttles appreciated. Scott and Debbie are personal friends and he is my CPA - they could not improve this facility. It's spectacular. Great marina staff, like the no parking fee for boat trailer and vehicle Would like to see a camp host at Schoolhouse. Felt uneasy about late night traffic through camp. No one there to assist campers.
		We'll come back; Ranger was very nice
		Very friendly staff
	Staff/	The owners of the marina and ALL the staff are wonderful. They are all so helpful, professional and friendly, always. The marina is very well run, very organized.
	Employees	Staff/Rec agency is doing a GREAT job; we LOVE it here and appreciate all their hard work
		Sheriff/ranger making rounds at campgrounds and on water is great. Campsite neighbors were all nice.
		Really nice marina staff but would be helpful if people answering the phones had more
		accurate information about directions/distances within NBBR
		Marina staff does a good job but buoy lines need maintenance
		Marina staff is exceptional here
Overnight		Marina staff is great to work with would like to pump out more frequently. Nice to have a
Visitors		bar/floating restaurant. Great addition to marina/lake. More choco tacos, soft serve ice
(cont.)		cream. Would be great for sale at marina store.
		Good customer service overall here. Marina staff is super nice and accommodating -
		really make it fun to visit here!
	Misc.	This place is great, that's why we come here. The addition of a webcam would just make
	Suggestion	it all that much better.
		Website reservations were convenient and easy to use
	Reservations	Phone reservations too long on hold, not convenient
		Fact that you must call in reservations is hard with work day hours - lost out on some available site because had to delay calling by a few days - would like to be able to reserve online; Showers; Lights in bathrooms
		Add showers
		Almost ran out of toilet paper on this trip in campsite bathrooms. Bathrooms needed
		cleaning/charging badly overflowing
		Always awesome here. We only come on weekdays and in the off season. We have been
		coming here for the past 12 years and love it. The restrooms are always clean and when
		we do camp it is always a great experience. Thank you to the staff that keeps this place
	D4 0	our favorite.
	Restrooms &	
	Showers	Would like hetter betterooms at pionic gross and would like more/better resources
		Would like better bathrooms at picnic areas and would like more/better resources
		(store/snacks) near the group camp and day use area. We are visiting friends at the group
		campgrounds and without a boat it's difficult to get snacks/treats.
		Bathroom, places to wash hands
		Bathrooms suck. Campsites are small and uneven
		Bathroom improvements at campgrounds

Table 7. (continued)

Table 7. (con	Theme	Comments
		We want showers!
		We camped 4/22/12 thru 04/25/123 and the lake and campground were completely empty
		which made for a most relaxing and peaceful experience. I'm sure when the travelers com
		it's quite the opposite. The place is very clean and trash on land and water were minimal.
		For the closeness and ease of access I will definitely return and camp during April. I
		didn't see any info on Bullards Bar.com regarding shower availability or if they exist.
		Upgrade bathrooms to flush
		Toilet paper ran out in all restrooms; Marina is wonderful, great staff; Want choco tacos at
		concession store
		This is my first time here and I think the flush bathrooms are great and signs inside the
		campgrounds are also really good. I like it a lot here.
		The restrooms could be monitored a little more during slow times. Also a light in the
		restroom would be a big improvement.
		The restrooms at Schoolhouse campground are great, but the ones at the boat launch areas
		are not good - they smell, are dirty, and make me not want to use them.
		There should be much better bathroom facilities. Lighting, soap, paper towels. Campsite
		#9 - Hornswoggle. More water spigots should be readily available. We were thrilled
		getting our batteries charged for our travel tracker at the marina. The mosquitoes were
		MUCH better this year hopefully they are spraying. Keep it up! We always have a great
		time! A beautiful place to vacation.
		Nothing, great area! Just anything to improve the bathrooms
		More updated bathrooms in parking lot at Cottage Creek Boat Launch. Flush toilets or
		waterless urinals
		Maintain as is and better lighting at restrooms solar array style lighting would be
Overnight	Restrooms &	environmentally conscious and cost effective. Consider installing.
Visitors	Showers	Lights in bathroom
(cont.)	(cont.)	Lights in bathrooms
		Lights in restrooms
		Lights in restrooms; Would like dump station, showers; Trails to/from boat ramp to make
		parking better - or shuttle. Love water temp!
		Lights/showers/trash in bathrooms needed need soap/paper towels.
		Lights/soap in restrooms need & trash cans. Need better single vehicle parking @ Emerald
		Cove. Need more signs/information re boating safety especially in regard to canoes/kayaks
		felt it was too crowded to kayak safely? Want more shoreline camping opportunities
		Just showers
		I would love to have electricity in bathrooms; There was a bear in the campground last
		night banging on our food storage locker.
		Showers and electricity at restroom would be very nice
		Showers are needed and restroom upgrades needed
		Showers at Hornswoggle
		Showers would be nice
		Showers would be nice. A lot of caterpillars.
		Showers! Please!
		Showers, full hookups, bike trail, someone supervising the boat launch at busy hours to
		help those who don't know what they're doing
		Need showers at campgrounds
		Need to do something at bathroom smell; Enforcing late night rowdiness - noise; Could
		use speed bumps on campground roads to reduce danger on roads (dangerous for kids)
		Need to have restrooms near group camp. Dogwood so we don't walk through other sites!
		Our group of friends always has a great time here. The only thing missing is SHOWERS!

Table 7. (con	Theme	Comments
		Blasting music/rowdy until 12:30am had to call sheriff because when they called ranger
		station - no answer. Overly unhelpful experience from both sheriff and rangers. Plan to
		speak to ranger later on. Hope to move sites as music started up at 8am again.
		To better preserve the quality of this recreational area, it would be too somehow limit the
		number of people on certain holidays. 2. Also I believe a boat inspection for the mussel
		clams should be instituted ASAP many boaters from infected waters com boating here
		Wish the water level was higher. 2. We avoid the lake sometimes because of unruly wake
		boarders and too many on the water. 3. More information on fishing reports as for as types
		of baits and location. 4. Wish the reservations were all online.
		Houseboats rented were barricading coves with waterfalls and refused to let other boaters
		go beyond their boundary to see areas
		1st time and it was really great. Would definitely have used more facilities, however, I
		was meeting and conversing with long-time users the majority of the time. As such, the
		group site was great. Cheers.
		We would like to have a limit on decibels of noise/music on boats. We love Bullards Bar!
		Thanks for asking!
		The biggest problem for us house boaters is the wake-board crowd. They make huge
		wake that rocks our boat while underway and when we're beached also. There should be
		some rules of consideration and policing of the area so these rules are enforced. It would
		also help to have signs posted to this effect. Thank you.
		Speakers on the roof top of the house boat
		Rude neighbors playing musical instruments late at night disturbed our enjoyment of using
	Rules and	NBBR this trip.
Overnight	Regulations	My family and I have been coming to Bullards over the last 18 years; we loved the lake so
Overnight Visitors	Regulations	much that we bought a houseboat so we could spend more time there. Over the last 5 years
(cont.)		we have seen the lake's pristine qualities degrade with the onset of Wakeboards and just
(cont.)		more people using the lake. On many nights we have been kept awake until 2 or 3, 4am
		with the shore campers or houseboats partying with loud music, running their boats at full
		speed and just being plain rude. Not only are many shore campers loud we have picked up
		human feces, trash, dog poop, burned cans, as well as broken beer bottles from fire pits.
		As well as put out many campfires left by campers. This year the water level being so high
		and shore camping being canceled until July, [was truly] one of the best Junes we have
		ever had on the lake. We still had to pick up after day campers but at least we did not have
		to put up with music blasting until early in the a.m. boats running at full speed at night.
		Please whatever you do, do not add parking, houseboats, or anything. If you want to save
		the amazing quality of this lake, keep it small. And if there is shore camping someone
		needs to regulate and manage the shore campers to make sure they have paid for a permit
		as well as a Port potty so they do not leave their [expletive] on the shore for someone else
		to clean up. And to make sure that they understand they are not the only people on the
		lake. Sound travels a long way by water. Please understand that I love this lake. It is our
		summer home and we want to be able to share it with our grandchildren.
		Loud music between 2 and 4am overnight from houseboat parked in cove very disruptive -
		woke up every campsite.
		I think they should ask people if they plan on playing music or staying up all night. That
		way all of those people can be put in one area and the rest can enjoy their stay.
		Don't overregulated this area!
	227, 1	Ban wake boats. Ruin lake for all users.
	Wireless	Wi-Fi would be great
	Service Wildlife	More bears please! We didn't see any.
	vv mume	More bears prease: we didn't see any.

Table 7. (con	Theme	Comments
-JF - 51 , 10101		Trash at boat launches on docks. Can be pandemonium at boat launches. Enforce
Overnight Visitors (cont.)	Trash Management/ Pest control	campground rules - numbers in sites, parking, rowdiness. Need to enforce campfire rules. Noted people jumping off floating restrooms without PFDs lots of people. Enforce loudness and speed in campgrounds The dumpsters are too tall for me to reach. I'm 5'4 but required assistance Need recycling bins at boat launch for unloading boaters - the trash bins are plentiful but
		recycle cans, plastics Not enough recycling containers/need to empty more often. Not enough bathroom checks. Marina customer service was great - phone service and boat repairs, but staff could be more knowledgeable about repair services/boat batteries. Showers and lights would be nice. Shuttle service to/from launch parking areas. At Dark Day Boat Ramp there are plenty of trash bins, but not enough recycling bins. There are always plastic bottles over flowing to the side of the recycling bin. Need warning on brochures/marina/sign boards about mosquitoes! They are bad. Helpful to have trash bins on beach to reduce litter. More water patrols on busy weekends. Lots of "jerks" on the water out there
		First time visit for us - we will definitely return. Please add picnic table and trash can at Dam Overlook
Day-Use Visitors	Accessibility/ parking	1st: I have been coming here for years. And now I am getting older I think you should have parking lower on ramp for seniors. It should be paved so cars have traction. When water in lake is low a young healthy person can die walking up to parking lot to get car. 2nd: Boat-in campsites should have at least 1 floating row of slips. People with nice boats can't beach them. 3rd: Camping at high water line would be nice. The campsites are a long way from water edge. Other than that it is a great place. Dark Day dock needs more timely put-in for overall use; more people would launch more often if put in earlier. Plant trees or reforest the shorelines. Post fire areas need aesthetic improvements. Better accessible parking needed at all boat launches - either more spaces or better placed/marked. Need a dump station here as there isn't one in this area at all and people will dump along roads or in any area they can get their RV sewage out even if not safe place More handicap parking spaces needed at Dark Day boat launch More shoreline access would be great Need to offer a shuttle to parking/boat launch ALL the time not just on some occasions Nice not to have to pay for additional vehicles parked at campground. Since we are just joining friends for the day here they are camping at schoolhouse and we live nearby so day-users. Open the gate all year; Thank you
		Parking at Dark Day very steep; Previous visits have experienced overzealous rangers, but overall had great experiences. Need better parking options for short day users. (1-2 hour parking or preferred parking) Paving road highly desirable. Need picnic table! Mostly wish they would allow fires (with permit) so we could cook fish we catch here.
		Shuttle service to parking would be nice. Keep it free! Shuttles uphill are essential for access. Kids in summer are rude and inconsiderate need more patrols for safety! Steps to boat launch from parking; Sign notifying camp closure

Table 7. (con	Theme	Comments
- J.P. 02 (13000		Would LOVE trails to connect to the North Yuba trail system - that would make this trail
	Accessibility/	system epic! It's not too far and that would draw so many users. Picnic/day use areas are
	Parking	pretty crap - I wouldn't bring my kids here. Shoreline too steep/rocky. Allow access to
	(cont.)	migratory salmon. This dam doesn't seem to serve enough purpose.
	(*******)	Would prefer gates open year round.
		It would be nice to have a boat ramp and parking that was not as steep as they are.
		Seems very low water levels - drastic change in a short time. Can create access problems
	Boat Launch/	for people with disabilities - shorelines steep. Beautiful area! We love it don't change
	Water level	anything except water levels.
	vvater lever	Would like an improved turnaround at boat launch fix hole on launch road. Keep open
		year round. We are very local.
		Campsites are not accessible so we can't use them
		Not very mountain bike friendly for trails. Need obvious signs. Trail maintenance needed.
		A map [that is oriented] to mountain bikers is needed.
		Picnic/Camping areas should have signs telling people not to burn garbage. A small
		amount of plastic or Styrofoam can stink up a large area when tossed into a campfire.
		Recreational target shooting in the woods should also be discouraged as it's a nuisance and
		potential danger.
		Prefer picnic tables @ Moran road day use & dam vista areas
		Prefer to avoid the crowds, hike mostly when the crowds aren't around. Like how often
	C1/	sheriff patrols. Trails are well maintained. More trash receptacles would be preferred. Really nice Good job! Need safe place to put boat at/or near our campsite is always an
	Campground/	
	Trail	issue! Would like access to trails for horses and equestrian campground.
Day-Use		USFS needs to repair trail landslide so we can bike the whole BBT!
Visitors		We have a 34' fifth wheel. Like to see sites in camping area for pull through large units
(cont.)		could camp here much more
		Working with USFS recreational officer at Bullards and he is very good to work with. He
		is considering having work done on Bullards Bar Trail improving it for the mountain bike
		user group. Thanks
		Would be good to clear blockage on trails. It would be great to take down the dam so the
		salmon could go upstream. Love the no fees for water use - keep it.
		Would be nice to have camp host again - camping can be an issue with noise and fires left
		going unattended
		As a local educator I would like to see more informational kiosks at the trailheads. More
		opportunities for students to interact and [illegible] The trails are fairly well kept up some
		[illegible] It would be beneficial to have a restroom and trash facilities to eliminate toilet
		paper [illegible] I would enjoy spur trails from the marina trail down to the water.
		[Illegible] at holidays when boaters/campers play music all night very long VERY loudly.
		Also, there is use of firearms and firecrackers throughout the summer
	Educational/	As I noted, maps on trail markers would be nice. Also, at the east end of the trail along the
	Interpretive	lake when it climbed up to the ridge, it popped out along a series of un marked fire roads.
	Programming	It was hard to find Marysville road from the jeep trails (see map on back) [Map notes
	& Signage	"poorly marked" where BBT intersects with access road near Camptonville]
		Better signage. Re: boat traffic on water circling to the right occasional problem. Kiosk at
		entrance is precursor to charging fees. Regulation - keep as is. Need designated
		motorcycling parking.
		Better trail signage especially at Camptonville BBTH, heading back toward dam.
		Sometimes gas pumps get blocked (sometimes) by other boaters not filling up. Like
		privacy at this lake - feels more like you can have it to yourself here.
		Make sign w/ map clearer, very blurry and hard to read

Table 7. (con	Theme	Comments
		More signs for trail parking; Traffic signs for cars within campsite
		Need more help with signs or room for boat launches. Can really get backed up and
		congested.
	F1 .: 1/	Need signs and add information to website. Need restaurants (seasonal) nearby.
	Educational/	Signage indicating separate boat launch for canoes and jet skis would be helpful; -Parallel
	Interpretive	docks (one on each side of ramp) would be great; More handicapped trailer parking;
	Programming	Happy with cleanliness
	& Signage	Too much litter in the summer. Not too many signs - like to see nature. Keep it as it is.
		Don't expand parking. Crowded in summer.
		Would like to see improved and increased single vehicle and boat trailer parking slots;
		Prefer keeping FREE launch at Dark Day boat launch!
		Don't start charging fees
		Excellent price! Closer trailer parking to day-use area for jet skis; More day use areas for
		jet skis; Gas pump on this end of the lake
		Fees too high here. Please increase maintenance.
		I think it is a crime that the Forest Service doesn't put the boat dock in the water! The
		boating and waterways paid a lot of money for it at Dark Day boat ramp. YCWA makes
		millions of dollars for power and water sales and they want to charge to put a boat in the
		water! We pay \$50 for fishing license. \$180 to fish in Collins per year. Paid registration to
		pick up boat trailer and boat. Only the rich will be able to fish. [Name and phone number
		given]
		I would pay to have the campsite open even in winter.
		Hook the dock up and don't want to pay for day use
Day-Use		My wife and I live 20 minutes away from Dark Day and have been boating on the lake for
Visitors		over 30 years. We only us it for boating, skiing, and swimming and usually visit in the late
(cont.)		afternoons for 3-5 hours. We love the fact the launch is free and would like to see it
(cont.)		continue that way with no fees. If fees go into effect, we would not visit as much and use
	Fees	other lakes in the area. Thank you for the opportunity to fill out your questionnaire and
		hope it was useful [name withheld]
		No entrance fees please.
		No fees should be charged to locals. Entry road is too sharp and winding at curves to
		safely trailer any boat to launch here.
		Please don't charge any entry fee of \$15 or \$20 to use this lake! I think the camping fees
		would be the place to go if you're [sic] going that route. Do all you can to promote and
		keep your spotted bass population healthy. I fish and boat here around 100 days a year and
		my ashes will be spread over this beautiful place. I love this lake.
		Totally surprised, elated. NO FEES for boat launch/day use. What a CA concept! TG had
		the drive is 60+ miles at 4.50/gal
		USFS message - use some of the \$54mil budget magically discovered to keep NBBR free
		for locals' use. We're from North San Juan and we like free access.
		When new Bullards dam was done there was a condition that locals who live within (I
		think) 15mi of the dam - they would not be charged a fee if at any point in time fees would
		be changed -
		Why pay twice? No to and police state??
		Better trout fishing and large cocaine please!!! PS Locals should not have to pay at Dark
		Day boat launch. PSS Locals need boat ramp docks at Dark Day in winter please and
	Fishing	thank you
		Caught no fish but we will be back
		Fish appear to be underfed big heads small bodies compared to the last two years. Also,
		number of catchable fish appear to be falling. If continues will no longer use facility.

Type of Visitor	Theme	Comments
31		Great fishing lake - beautiful spot for a quiet day of fishing. Summer time can be a bit
		crowded with houseboats etc. But fishing is still great. [Comment from p3 - Lake does not
		buoy/mark underwater obstructions - could run over subsurface rocks in middle of lake far
		from shore very dangerous!
		I am glad to see that the Konkani fishing has started to improve. The previous few years
		were terrible.
	E. 1.	Make water warmer
	Fishing	More fish plants
	(cont.)	Plant more fish
		Prefer more bait or forage fish to be planted here - habitat improvement/maintenance -
		Lake is abused and overused in summer. Do not want fees changed! Very scenic - love it
		here
		We like that this is usually a good fishing location. Too many campers and skiers limit the
		months we will fish here. We like it the way it is - would prefer designated fishing areas
		up river so skiers and fisher men didn't get in each others' way
		A great area for a disc golf course to bring people into the forest without changing the
		forest - diversified recreation. Protect the forest, engage the local youth in civic pride
		taking care of the course. A proposal has been submitted to TNF regarding this!
		Beautiful area - scenery nice - new to area. First time out, but look forward to visiting!
		Beautiful here, love it!
		Beautiful lake only small fish at this time. Very enjoyable.
		Beautiful lake, good access, uncrowned, pristine!
		Fun day and I won the tournament too!
Day-Use		Generally pleased
Visitors		Grateful this area is here and we have access
(cont.)		Great cycling mountain biking. I appreciate that mushroom hunting is allowed. Thank
		you!
		In my opinion, best lake in my area. A great place to put the day behind you and enjoy
		life. Thank you.
		It is a great area. I mountain bike here usually. Seems like mostly a boaters' area so it is
	General Positive Comments	good that the shore is being utilized too for land based recreation.
		It was a pleasant visit. Thank you.
		Great lake. Love it. Please don't start changing it!!
		I prefer using this lake because people who boat here understand how to boat on the lake -
		because they come on a regular basis. No "weekend warrior" issues here.
		It's all well and good
		Just checking out the area and what's available - beautiful area/reservoir
		Keep as is.
		Keep as primitive, "as is" as possible - less tourists & less traffic!
		Keep it as is! No changes
		Keep it as is. Nice area!
		Keep it free to access! Love it here.
		Keep lake natural - Prefer no development
		Keep this area open, don't close it for the water.
		Leave alone!!! Get it?
		Leave as is don't change anything; Staff does a great job here
		Like a sandy area for kayak launch
		Like it here
	ı	Like it here- live nearby. Need better bathrooms and closer parking

Type of Visitor	Theme	Comments
		Like it the way it is. Don't change a thing!
		Longer dock at Dark Day for busy days
		Love NBBR
		Love the boat rental opportunities. Makes it really easy to enjoy the lake.
		Love this lake
		Love this place - You are doing a great job! [Name withheld]
		Scotch broom removal - I maintain trails while dog walking, pick up trash in the area; I've
		lived here for 7 years improved trails since living here - Love low crime level, quiet
		access, Leave it alone - keep as natural as possible
		Seems like a nice rest stop
		That I would come back to visit. Fun trail (once I found it) good time. Beautiful lake
		This is a great lake during winter months. I do kayak it also (it's warm) I avoid summer
		due to skiing and amount of people. Great trails and also good signs. Add more with
		distances from here to there. Open at least 1 garbage bin. I'm excited about the bass
		population too.
	General	This is a nice, clean, beautiful area. The restrooms are maintained and the area is always
	Positive	clean and free of garbage. I bring my grandkids up here because it's so nice. Keep up the
	Comments	good work.
	(cont.)	This is a pit stop on the way home
	, ,	Very nice place be back
		Very surprised. No other boats at the ramp, only a couple of boats on the lake. Beautiful
Day-Use		out today, lake almost full. 40 spots in the boat today with largest over 5 pounds.
Visitors		We are new to the area and enjoyed our visit to Bullards Bar. It's a pretty lake and area.
(cont.)		We love this area and come mainly during the weekdays
		We use this recreation area very often in the summer and appreciate it greatly. The new
		recycling bins in the parking lot are great. Easier access to garbage would hopefully
		improve the litter situation. Possibly some "pack it in/pack it out" signs would help. We
		always pick up trash of others when leaving. We also boat, fish, and occasionally camp at
		Bullards. Thank you for keeping day use free.
		When it is so low it is real hard to get to the lake if you don't have a boat. Definitely not
		handicap friendly. But we have a boat (and an aunt who had Polio) and it is a beautiful
		lake and very user friendly on the lake.
		Would be nice to have more shoreline; -Reasonable gas prices; -Other place don't change
		for; -Really like Emerald Bay Cove canopy and chairs; - Love shuttle when water is low
		I am a local resident. My concerns here at the lake are the jet skis, too fast too close to
		people at Dark Day use area and not enough single car parking. My house is above the
		lake and most every weekend there is a 24hour shoreline party. I was asleep the other
		night and at 3a.m. I thought I was going to be bounced out of my bed the music was so
	D 1 0	loud. Shooting guns all day, we were afraid to walk the shoreline trail at lower Rebel
	Rules &	Ridge Trail. That's a real popular cove, so the best time at this lake for us is when the snow
	Regulations	flies and the fishing isn't at its best. No one but my dog and me and a few local fishing
		buddies. Thanks for asking, can't wait for my next survey.
		Good water police coverage; we appreciate it. Love it here.
		It wasn't a recreational experience. The dog and I took a ten minute stop. He needed a rest
		stop and so did I. We usually stop at this spot for some reason.

Table 7. (con Type of Visitor	Theme	Comments
		My name is Don Perkins; (916) 393 3964. I would like to volunteer for an in person
		interview. My family settled in this area in 1850s. We own property on Moran Rd and
		Oregon Hill Rd. Prior to 1970 there was a USFS campground at Oregon Creek near the
		old dam. Then much later the USFS abandoned the burnt bridge and Cottage Creek
		campgrounds. No camping. Sites exist on the west side of Bullards Lake. This is terrible!
		Moran Road (named after my grandfather is the only access to the lake on the west side.
		This is a very heavy day use area. In 1998, the USFS attempted to block this access with
		boulders. I organized people and the Yuba Co Board of supervisors to work against this
	Rules &	closure. We succeeded I am 69 years old I know this area very, very well. I hope you
	Regulations	contact me.
	regulations	Often at Dark Day Launch I see and observe people fishing (and drinking). I really think
		fishing should be prohibited in that area. Also, they will pull their vehicles down the
		launch. This situation is "typical" at Dark Day; 2. Install a floating dock at Dark Day; 3.
		Parking for boats/rigs at this lake is inferior to Oroville. I know a lot of retirees that avoid
		Bullards that live close that opt for Lake Oroville.
		We love coming here for walks and kayaking/canoeing. I wish that other people would
		keep their dogs on leash so we don't have to worry about issues with our dog who is
		, , ,
		always on leash.
		1st mile of single track along the lake from Old Camptonville Rd in need of brushing out
		and temp trail reruns needed to be finished. I don't know what the USFS is going to do
		about the gnarly slide west of Dark Day!! I am a BONC member and have done some
		volunteer trail work the past 16 years here at Bullards
Day-Use		Absolutely LOVE this place - no complaints!
Visitors		Area is very well maintained compared to some areas I've been to. Thank you!
(cont.)		Been visiting since 1970. Quit cutting down trees-better screening for privacy between
		campsites so please do not clear out trees inside/within camping areas!
	Maintenance	Do not overdevelop this lake or site
	Wantenance	Get landslide cleaned up. Like the single track trails here. Keep it open, keep it free. Trails
		need better signage and identification.
		I personally don't see the damage from dredging. I see more damage from the hillside
		being processed by people who don't know better.
		More trails, better year round maintenance (i.e. tree removal), bridge over ravine down
		from Dark Day
		My concern is keeping trails open and free of trees - I call USFS directly to clear it
		This facility is run really well here and people take good care of customers. Here to sculpt.
		Not using much in facilities today
		Although today I was only visiting Hornswoggle Campground for some dog training, I
		frequently visit Bullards Bar throughout the year for numerous recreational activities
		including: boating, wakeboarding, waterskiing, swimming, kayaking, paddle boarding,
		mountain bike riding, jogging, hiking, etc. I love this area and the upkeep and maintenance
	Concession	are top-notch. I would like to see non-motorized watercraft rentals (kayaks, paddle
	Services/	boats/board, wind surfers etc.) available. A marked off swim area and a nice restaurant at
	Restaurant	the marina.
		Don't tell anyone about this area - we like it almost as is - restaurant would be awesome.
		Need a place to have lunch here - a picnic table would be great
		Restaurant at dock; otherwise very pleased with camping and boating areas; Additional
		buoys
		1

Type of Visitor	Theme	Comments
Day-Use Visitors (cont.)	Staff/ Employees	Doing a great job @ marina - staff is awesome at marina and the US Forest Service does a great job collecting trash around here. Sometimes I wish water level was higher for fishing - I've been visiting since '69.
		Estimated group size = 25 volunteers scotch broom clearing effort by CA Hounds man and No Central Calif. Hounds man volunteers also heard about this volunteer opportunity via Yuba County fish and game commission. Original read about opportunity in local newspaper the Appeal Democrat and we are meeting a USFS guide for trail overview Great staff! Great staff; well run ramp/rec area Our trip today was great. We had family visiting from Montana and we wanted them to see a beautiful California Lake. I would request the fish and game patrol the campsites during the summer better. We camped at a boat-in site and were bothered by a large group of drunken guys. We didn't see a sheriff or fish and game guy all weekend. Other than that, great place!
		Rather not have USFS overseeing this location - pull out! Staff at marina and store are great. Steep curbs make it difficult to trailer in our boat to Dark Day boat launch. We love the area! Love marina staff. We camped up here for years and bought a home off Moran because we liked it so much. We think you al do a great job maintaining the area.
	Restrooms	Bathrooms here are horrifying - the smell alone is so bad, I'd rather use the trees! Clean restrooms with soap and water
	Trash Management	Cleaner restrooms, flush toilets please! Need ADA access for relative! Chemical spray on road to Moran Rd boat launch area on side of road to kill plants is bad for environment and plant/fire hazard - need to clear if kill it. Trash/bottles/broken glass is a problem. More trash cans nearer water; Keep water lower for shoreline camping. [Additionally -
		several comments from pg 6 on preferences]: Water too high, clear pine needles from picnic areas None to add today's visit EXCEPT* Please keep jet skis out of the day use swim area.
		Please stop all the shoreline camping west of Dark Day all the way up to Willow Creek Inlet. All summer long we hear gun fire and loud thumping music all night long. People leave trash and cig[arette] butts all over shoreline. Today we counted over 20 cig[arette] butts in 300 yards. Thank you for your time. Keep NBB blue. [Name withheld]
	Wildlife	Only here for two weeks' window to pick wild mushrooms when no snow on ground Would like to see replanting of vegetation from post fire continue ability to deer hunt in area

Yuba County Water Agency Yuba River Development Project FERC Project No. 2246

Page Left Blank